# **Not Built**


Building 4001

Building 4052

Building 4638

Building 4639

Building 4640



#### **Site Identification:**


Building 4001 Support Office Expansion

### **Operational Use/History:**

• Building 4001 appears only in the left margin of the March 15, 1962 Industrial Planning Map with the note "not completed." It is not listed in the regular list of building numbers and descriptions, and is represented on the map with an X, rather than a building outline. The building was not represented on any other map, or in any other records. The File Look-Up Database lists one incident associated with Building 4001; however, the incident report refers to Headquarters 001, which appears to be a DeSoto building. As such, it appears that Building 4001 was never built.

#### References:

- 1- SSFL Area IV, ETEC Industrial Planning Maps, 1962-1992.
- 2- Review of Radiation Safety Records Management System, 2003.



### **Site Identification:**

Building 4052

Systems for Nuclear Auxiliary Power (SNAP) Nuclear Operations Support Building

# **Operational Use/History:**

• Building 4052 appears only on the July 14, 1964 Industrial Planning Map. The building was not represented on any other map, or in any other records. It appears that Building 4052 was never built.<sup>1</sup>

### References:



#### Site Identification:

Building 4638 SNAP Office Trailer Complex

### **Operational Use/History:**

• Buildings 4638 appears only in the left margin of the March 15, 1962 Industrial Planning Map. It is not listed in the regular list of building numbers and descriptions, and is represented on the map with an X, rather than a building outline. The building, which would have been a trailer, was not represented on any other map, or in any other records. As such, it seems most likely that Building 4638 was planned but never constructed.

#### References:




#### Site Identification:

Building 4639 Industrial Engineering Office Trailer Complex

### **Operational Use/History:**

• Building 4639 appears only in the left margin of the March 15, 1962 Industrial Planning Map. It is no listed in the regular list of building numbers and descriptions, and is represented on the map with an X, rather than a building outline. The building, which would have been a trailer, was not represented on any other map, nor in any other records. As such, it seems most likely that Building 4639 was planned but never constructed.

### References:



#### Site Identification:

Building 4640 SNAP Office Trailer Complex

### **Operational Use/History:**

• Building 4640 appears only in the left margin of the March 15, 1962 Industrial Planning Map. It is not listed in the regular list of building numbers and descriptions, and is represented on the map with an X, rather than a building outline. The building, which would have been a trailer, was not represented on any other map, or in any other records. As such, it seems most likely that Building 4640 was planned but never constructed.

#### References:

